Kumamoto no Sugata 2021 (Various statistical data of Kumamoto 2021)



National Route 57 North Restoration Route (Aso City) (Provided by Kumamoto River National Highway Office, Ministry of Land, Infrastructure, Transport and Tourism)

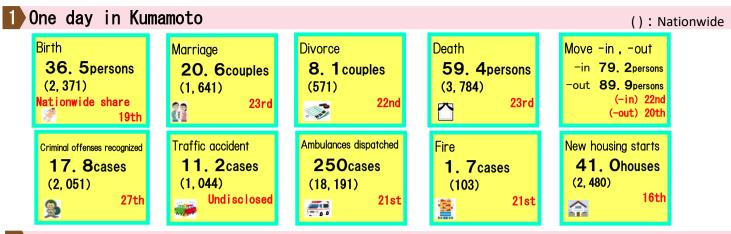


Four years have passed since the Kumamoto earthquake that occurred in April 2016, and powerful and creative reconstruction is progressing in various parts of the prefecture. In August 2020, the entire JR Hohi Main Line was restored. The limited express "ASOBOY!", which runs dashingly through Aso's magnificent caldera, was also back (lower right photo). In October, the "National Route 57 North Restoration Route" was newly opened, and the sight of the reclining Buddha that spreads when passing through the tunnel (lower left photo) brings out the new charm of Kumamoto and Aso. Furthermore, the majestic appearance of Kumamoto's symbol "Kumamoto Castle" is reviving step by step (upper photo). "Kumamoto no Sugata 2021" introduces the current Kumamoto with the latest statistical data.

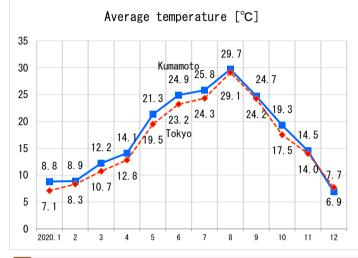
Kumamoto's special pr	oducts (agricultura										
Nationwide sha	re and production v	[Source: Ministry of Agriculture, Forestry and Fisheries, National Tobacco Cultivation Association Central Association									
	Rush (2019)	Dekopon(2017)	Tomato (2019)	Watermelon(2019)	Leaf Tobacco(2019)						
	<u>1st Place</u>	1st Place	<u>1 st Place</u>	<u>1st Place</u>	<u>1st Place</u>						
Nationwide share	<i>99. 2%</i>	27.9%	18.5%		<u>16. 7%</u>						
Production volume	(7, 100 t)	(12, 200 t)	(133, 400 t)	(52, 100 t)	(2, 800 t)						
* The data of "Leaf tobacco" is the total weight sold											

You can download "Kumamoto no Sugata 2021 (Various statistical data of Kumamoto 2021)" (PDF version) from the Internet. https://www.pref.kumamoto.jp/site/kumamoto-no-sugata/

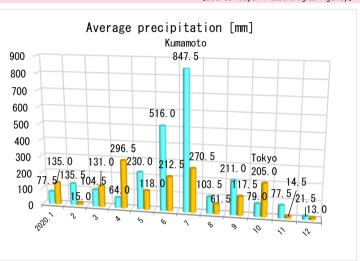




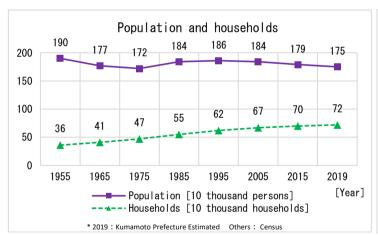
2 Climate

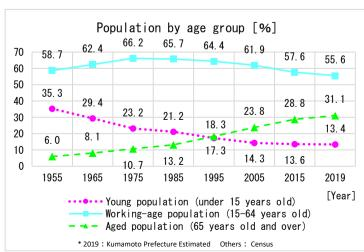


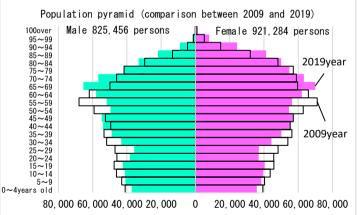
[Source : Japan Meteorological Agency]



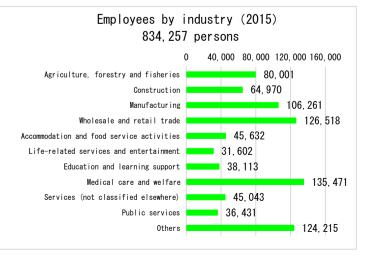
3 Population






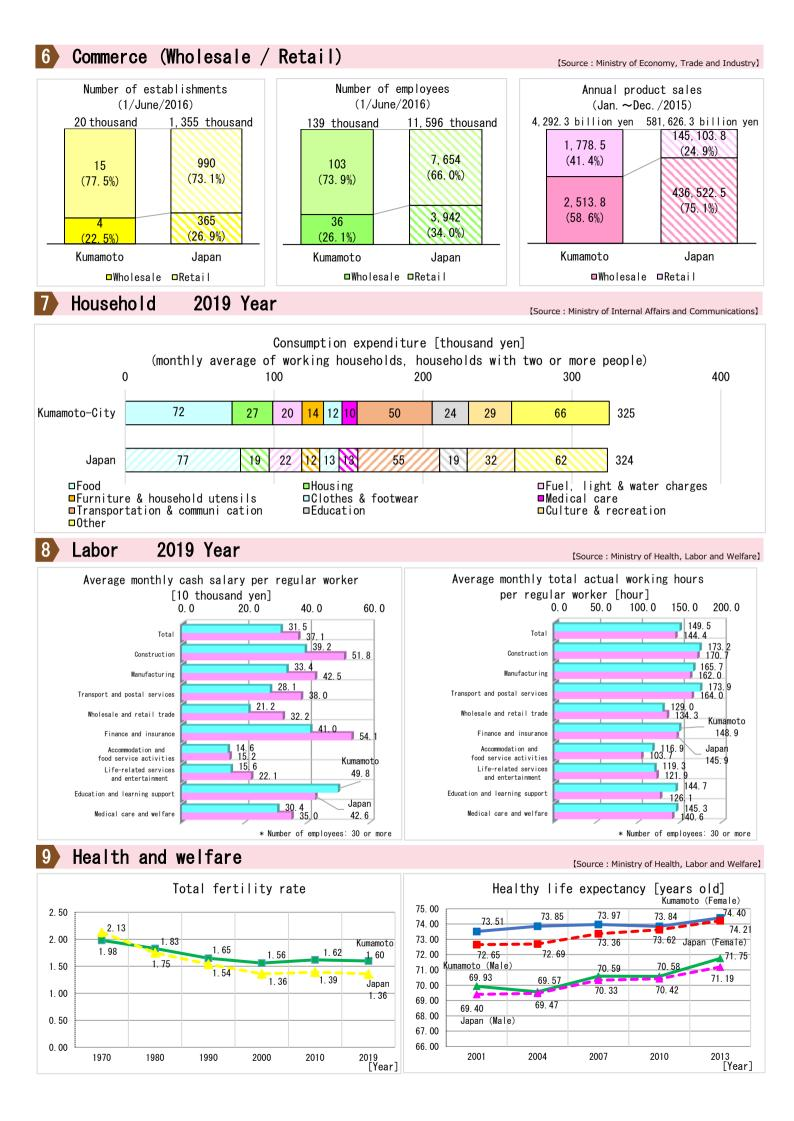


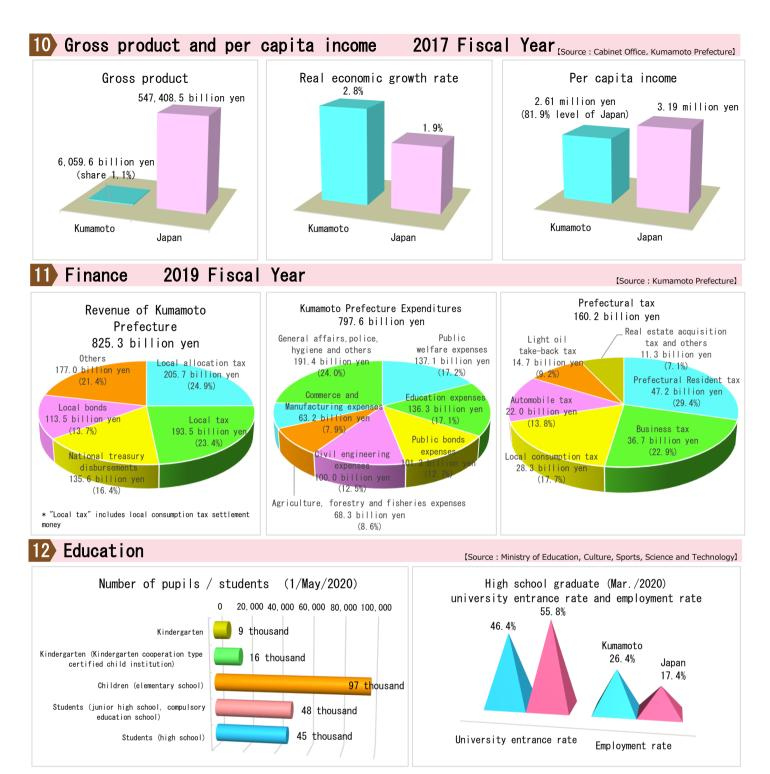
[Source : Ministry of Internal Affairs and Communications, Kumamoto Prefecture]



4 Agriculture, forestry and fisheries

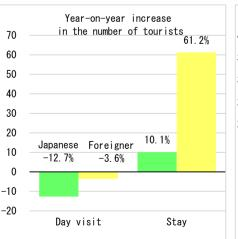






13 Tourism 2018 Year





[Source : Japan Tourism Agency]

40.000	Tourist consumption unit price of tourists										
40, 000					3	7,600 y	/en				
35, 000											
30, 000			2	5, 939	ye	n					
25, 000											
20, 000											
15, 000	Japanese	Foreigner 7 109 ven									
10, 000	5, 425 yen										
5, 000											
0	_										
·	Day	visit			St	ay					

Data of Kumamoto prefecture compared with the whole country (Japan)												
	Item	Item Unit			Japan	Research year	Source					
1	Area	km	7, 409. 45	15	377, 975. 24	2019	Geospatial Information Authority of Japan					
2	Population	1000 person	1, 748	23	126, 167		Ministry of Internal Affairs and Communications					
3	Population density	person∕kmÅ	235. 9	27	333. 8	-	Caluculated by Item1 and Item2					
4	Elderly population rate	%	31. 1	23	28. 4		Ministry of Internal Affairs and Communications					
5	Total fertility rate	-	1.60	8	1.36	2019	Ministry of Health, Labor and Welfare					
6	Elderly workers rate	%	21.9	33	22. 5	2015	Ministry of Internal Affairs and Communications					
7	Female workers rate	%	47.4	18	45. 4	2015	Ministry of Internal Affairs and Communications					
8	Female manager rate	%	19.0	2	16. 4	2015	Ministry of Internal Affairs and Communications					
9	Number of persons engaged in Agriculture (per 100 thousand person)	person	4, 026	8	1,650		Ministry of Agriculture, Forestry and Fisheries					
10	Gross agricultural output	100 million yen	3, 406	6	91, 283	2018	Ministry of Agriculture, Forestry and Fisheries					
11	Number of persons engaged in wholesale and retail (per 100 thousand person)	person	7, 835	42	9, 136	2010	Ministry of Economy, Trade and Industry					
12	Annual sales of goods	million yen	4, 292, 321	23	581, 626, 347	2015	Ministry of Economy, Trade and Industry					
13	inanuracturring (per 100 thousand person)	person	5, 442	32	6, 165	2019	Ministry of Economy, Trade and Industry					
14	Value of manufacured goods shipments (persons engaged 4 and over)	million yen	2, 845, 086	30	331, 809, 377	2018	Ministry of Economy, Trade and Industry					
15	Individual deposit balance (per person)	1000 yen	2, 694	38	3, 863	2019	Bank of Japan					
16	Number of personal bunkruptcy (per 100 thousand person)	case	59.3	21	63. 6	2019	District Court					
	Rate of owned houses	%	64. 0	36	62. 3	2015	Ministry of Internal Affairs and Communications					
18	Average monthly hours worked	hour	144. 1	19	139. 1	2019	Ministry of Health, Labor and Welfare					
	Average monthly cash salary	yen	276, 908	34	322, 552	2019	Ministry of Health, Labor and Welfare					
20	Number of hospital (per 100 thousand person)	-	12. 1	7	6. 6	2019	Ministry of Health, Labor and Welfare					
21	Rate of persons who joined in social services per year	%	32. 7	4	26. 0		Ministry of Internal Affairs and Communications					
22	Rate of senior upper	%	46. 4	35	55. 8		Ministry of Education, Culture, Sports, Science and Technology					
23	Starting salary of university new graduates	1000 yen	197. 0	31	210. 2	2019	Ministry of Health, Labor and Welfare					
24	Starting salary of upper secondary school new graduates	1000 yen	158. 4	34	167. 4	2019	Ministry of Health, Labor and Welfare					
25	Life expectancy	Year ^{male} female	81. 22 87. 49	7 6	80. 77 87. 01	2015	Ministry of Health, Labor and Welfare					

Kumamoto Prefecture is located in the center of the Kyushu region, with an area of about 7,409 km, which is the 15th largest in Japan, and about 60% of it is occupied by forests. Surrounded by relatively gentle mountains in the north and mountains at an altitude of 1,000 m from the east to the south, there are deep valleys showing the beautiful scenery everywhere. The western part faces the Ariake Sea and the Yatsushiro Sea, and continues to the East China Sea in the open ocean. It has two national parks, "Aso Kuju National Park" including the magnificent Aso with a world-class caldera, and "Unzen Amakusa National Park" consisting of 120 large and small islands, and has a beautiful landscape with mountains and the sea.



<< Prefectural emblem >> (established in March 1966) The Kumamoto acronym "Ku" was designed to shape the topography of Kyushu. The circle in the center symbolizes Kumamoto Prefecture, which is located in the center of Kvushu.



Prefectural flower Gentian



Prefectural Fish Prawn



Prefectural Tree

Camphor tree

Prefectural Bird Skylark

March 2021

Editing/Publishing: Kumamoto Prefectural Government Deparment of Planning and Development Statistics Division

〒862-8570

6-18-1, Suizenji, Chuo-ku, Kumamoto-shi, Kumamoto TEL: 096-333-1111 (Representative) FAX: 096-384-7544



◆Data of municipalities

Item	Land Area	Population ar	nd Households		Agriculture		Wholes	ale and Retail	Trade	Manufacuring			Children and Students enrolled		Public Finance		Item
City, Town, Village		Househo I ds	Population	Commercial farm households	Population engaged in commercial farm households	Area of management cultivated land (Commercial farm households)	Numbers of establishment	Numbers of persons engaged	Annual sales of goods	Numbers of establishment	Numbers of persons engaged	Value of manufactured goods shipments	Elementary school	Lower secondary schools	Revunue	Expenditure	City, Town, Village
Date of research	1/0ct./2019	1/0ct./2020		1/Feb. /2015			1/June/2016		Calendar year 2015	1/June/2019		Calendar Year 2018	1/May/2019		Fiscal Year 2018		Date of research
Unit	km	Households	Persons	Households	Persons	ha	Numbers	Persons	million yen	Numbers	Persons	10 thousand yen	Persons	Persons	million yen	million yen	Unit
Kumamoto Prefecture	7, 409. 45	730, 491	1, 735, 901	40, 103	71, 900	68, 842	16, 264	116, 265	4, 043, 180	1, 987	95, 110	284, 508, 611	97, 828	47, 878	1, 061, 238	1, 019, 095	Kumamoto Prefecture
Kumamoto City	390. 32	330, 788	738, 567	5, 084	10, 435	8, 594	6, 114	53, 434	2, 292, 056	461	18, 863	45, 876, 321	41, 569	20, 863	393, 708	382, 888	Kumamoto City
Yatsushiro City	681.36	50, 029	122, 354	3, 160	6, 829	5, 880	1, 388	8, 754	266, 283	152	7, 812	26, 887, 287	6, 379	3, 138	66, 457	65, 135	Yatsushiro City
Hitoyoshi City	210. 55	13, 474	31, 530	676	958	880	449	2,852	64, 858	59	1, 321	2,003,516	1, 719	820	17, 335	16, 829	Hitoyoshi City
Arao City Minamata City	57. 37 163. 29	20, 891 10, 188	50, 792 23, 340	414 389	798 601	623 372	402 283	2, 737 1, 780	54, 192 34, 759	51 33	2, 046 1, 614	3, 865, 027 4, 333, 759	2, 759 1, 170	1, 226 560	22, 050 15, 102	21, 657 14, 852	Arao City Minamata City
Tamana City	152. 60	25, 679	64, 327	2, 555	4, 952	4, 447	628	3, 717	87, 748	61	2, 826	4, 333, 739	3, 397	1, 840	34, 220	33, 227	Tamana City
Yamaga City	299.69	19, 525	49, 044	2, 518	4, 332	4, 171	497	2, 951	61, 768	101	3, 609	7, 440, 994	2, 544	1, 040	34, 068	31, 063	Yamaga City
Kikuchi City	276.85	17, 748	46, 119	2, 179	4, 175	4, 478	381	2, 514	113, 550	112	8, 730	19, 500, 115	2, 633	1, 274	29, 132	28, 857	Kikuchi City
Uto City	74. 30	13, 836	36, 027	767	1, 338	1, 105	304	2, 267	74, 517	46	2, 254	7, 928, 890	2, 187	1, 190	18, 316	17, 467	Uto City
Kamiamakusa City	126. 94	9, 879	24, 082	429	758	460	348	1, 417	24, 097	47	1, 035	1, 243, 268	1, 148	591	19, 263	18, 060	Kamiamakusa City
Uki City	188. 61	22, 498	57, 226	2, 104	4, 367	3, 987	526	3, 604	84, 548	90	4, 669	12, 132, 171	3, 146	1, 519	36, 049	34, 297	Uki City
Aso City	376. 30	10, 233	24, 946	1, 228	1, 881	3, 191	291	1, 619	40, 418	37	2, 230	8, 871, 917	1, 198	590	23, 124	21, 409	Aso City
Amakusa City	683. 82	32, 438	75, 327	2, 408	3, 688	2, 546	1, 301	6, 019	131, 479	130	2, 283	2, 982, 146	3, 739	1, 961	58, 996	56, 187	Amakusa City
Koushi City	53.19	22, 914	61, 818	505	1, 052	1, 275	271	1, 884	75, 811	46	5, 447	40, 594, 432	4, 855	2, 038	24, 026	22, 704	Koushi City
Misato Town	144.00	3, 542	9, 164	730	1,050	723	88	416	5, 860	13	217	369, 996	360	213	9, 686	9, 050	Misato Town
Gyokuto Town	24. 33	1, 842	5, 037	315	637	563	36	222	4, 301	6	193	240, 874	307	142	4, 038	3, 922	Gyokuto Town
Nankan Town	68. 92 19. 44	<mark>3, 488</mark> 6, 517	<mark>8, 900</mark> 15, 352	664	859 321	715 487	100	505 690	9, 084 12, 690	34 35	2, 254 4, 252	9, 074, 631 15, 206, 241	414 757	178 354	6, 322 7, 171	6, 184 7, 121	Nankan Town Nagasu Town
Nagasu Town Nagomi Town	98. 78	0, 317 3, 462	9, 155	225 826	1, 345	1, 103	118 105	497	7, 014	24	4, 252	2, 503, 401	430	193	7, 171	6, 933	Nagasu Town Nagomi Town
Ozu Town	90. 70 99. 10	14, 219	34, 911	460	944	1, 103	221	1, 859	84, 556	67	7, 462	27, 248, 778	2, 551	1, 042	17, 838	16, 611	Ozu Town
Kikuyou Town	37.46	17, 855	43, 350	362	755	977	397	4, 051	125, 939	28	4, 596	14, 151, 623	3, 053	1, 360	17, 750	16, 634	Kikuyou Town
Minamioguni Town	115.90	1, 662	3, 712	341	498	385	53	189	2, 747	4	57	86, 792	176	90	4, 729		Minamioguni Town
Oguni Town	136. 94	3, 310	6, 543	457	672	752	110	504	11, 786	10	112	165, 575	283	160	6, 079	5, 762	Oguni Town
Ubuyama Town	60. 81	528	1, 363	186	315	249	15	29	498	1	8	Х	79	36	2, 467	2, 338	Ubuyama Town
Takamori Town	175.06	2, 451	5, 745	360	659	1, 027	87	493	8, 727	13	343	800, 546	276	166	4, 991	4, 802	Takamori Town
Nishihara Town	77. 22	2, 408	6, 491	372	563	629	58	316	7, 731	31	1, 395	3, 847, 492	419	192	12, 205		Nishihara Town
Minamiaso Village	137. 32	4, 560	10, 258	839	1, 292	1, 416	67	267	12, 869	9	188	529, 650	474	234	17, 483	16, 313	Minamiaso Village
Mifune Town	99.03	6, 397	16, 444	628	885	962	138	1,079	36, 396	21	552	1, 084, 834	973	388	15, 426	14, 727	Mifune Town
Kashima Town	16.65	3, 627	9, 575	364	571	719	199	2, 126	98, 963	24	950	3, 597, 735	654	252	5, 755	5, 222	Kashima Town
Mashiki Town Kosa Town	65. 68 57. 93	11, 808 3, 752	32, 552 10, 006	632 660	1, 148 1, 023	1, 308 948	144 80	1, 439 370	67, 965 7, 868	36 26	1, 664 703	6, 365, 570 1, 239, 789	2, 136 595	1, 005 241	31, 268 10, 140	30, 276 9, 320	Mashiki Town Kosa Town
Yamato Town	57. 93 544. 67	5, 752 5, 401	13, 349	1, 878	2, 945	3, 402	173	674	16, 962	16	311	483, 251	595	241	10, 140	9, 320 14, 076	Yamato Town
Hikawa Town	33. 36	3, 401	11, 116	658	1, 621	1, 405	79	576	8, 526	10	79	86, 948	588	296	8, 556	8, 088	Hikawa Town
Ashikita Town	234.00	6, 214	15, 811	963	1, 419	886	164	992	15, 236	24	637	1, 753, 938	769	338	10, 375	9, 995	Ashikita Town
Tsunagi Town	34. 08	1, 678	4, 256	233	384	222	32	166	2, 883	11	136	224, 946	203	110	3, 215	3, 016	Tsunagi Town
Nishiki Town	85. 04	3, 711	10, 142	579	1, 014	1, 335	118	849	46, 312	9	1, 066	2, 930, 296	644	321	5, 869	5, 672	Nishiki Town
Taragi Town	165.86	3, 422	8, 847	680	1, 109	1, 081	102	597	10, 186	23	563	637, 795	490	258	7, 223	6, 823	Taragi Town
Yunomae Town	48. 37	1, 422	3, 578	256	387	403	50	177	2, 099	14	186	254, 156	192	82	3, 206	2, 997	Yunomae Town
Mizukami Village		777	2, 033	178	237	215	22	57	449	6	77	141, 469	115	77	3, 370		
Sagara Village	94. 54	1, 468	4, 023	332	523	681	35	194	3, 449	11	151	170, 333	210	122	3, 560		Sagara Village
Itsuki Village	252.92	431	898	26	37	18	14	40	438	4	38	40, 601	39	15	3, 749		
Yamae Village	121.19	1, 128	3, 205	253	353	306	16	100	1, 946	4	67	79, 817 v	246	125 93	3, 884	3,670	Yamae Village
<mark>Kuma Village</mark> Asagiri Town	207. 58 159. 56	1, 213 5, 334	<mark>3, 103</mark> 14, 480	199 788	282 1, 528	193 2, 176	22 146	93 817	840 17, 981	330	35 715	X 1, 243, 265	152 898	93 447	3, 944 11, 751	3, 658 11, 127	<mark>Kuma Village</mark> Asagiri Town
Reihoku Town	67.58	5, 334 2, 820	7, 003	243		2, 176	92	332	4, 794	30 14	314	251, 205	332	447 176	4, 885	4, 738	Reihoku Town
Source	Geospatial Information Authority of Japan	Z, 620 Kumamoto p gover	refectural		iculture, Forestr			Economy, Trade a			Economy, Trade a	•	Kumamoto p		4,885 Kumamoto p gover	refectural	Source